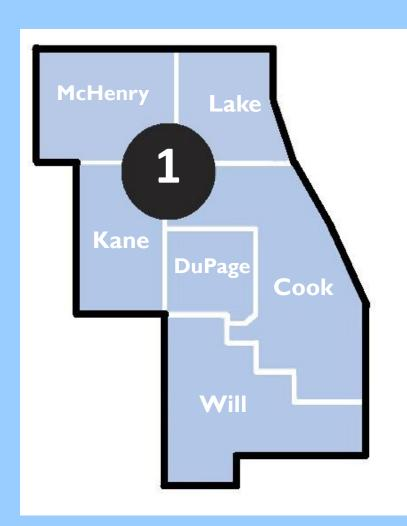




REGION 1 DISTRICT 1



DISTRICT 1



FY 2021-2026 Programmed Improvements

Roadway Maintenance	
Interstate NHS (miles)	77
Non-Interstate NHS (miles)	87
Non-NHS Marked (miles)	19
Non-NHS Unmarked (miles)	79
Bridges	
Interstate NHS (Sq. Ft.)	813,724
Non-Interstate NHS (Sq. Ft.)	1,073,975
Non-NHS Marked (Sq. Ft.)	12,308
Non-NHS Unmarked (Sq. Ft.)	671,931
Safety/System Modernization	
Interstate NHS (miles)	0
Non-Interstate NHS (miles)	3 0 3
Non-NHS Marked (miles)	0
Non-NHS Unmarked (miles)	3
Safety Locations (number)	192
System Expansion	
Interstate NHS (miles)	0
Non-Interstate NHS (miles)	30
Non-NHS Marked (miles)	2 2
Non-NHS Unmarked (miles)	2
New Bridges (Sq. Ft.)	840
Preservation	
Roads & Bridges (\$M)	644.888

= \$5.6B

For Construction, Engineering, Land Acquisition, and Utilities



DISTRICT 1

District 1 Total FY 2021-2026 MYP = \$5.6 billion

Interstate Bridge Replacement/Rehab/Repair	\$796M
--	--------

Arterial Bridge Replacement/Rehab/Repair \$728M

Interstate Reconstruction	\$2,000M (\$2.000 billion)
---------------------------	----------------------------

Arterial Reconstruction \$1,104M (\$1.104 billion)

Interstate Pavement Rehabilitation	\$161M
------------------------------------	--------

Arterial Pavement Rehabilitation \$134M

Interstate Pavement Preservation \$ 18M

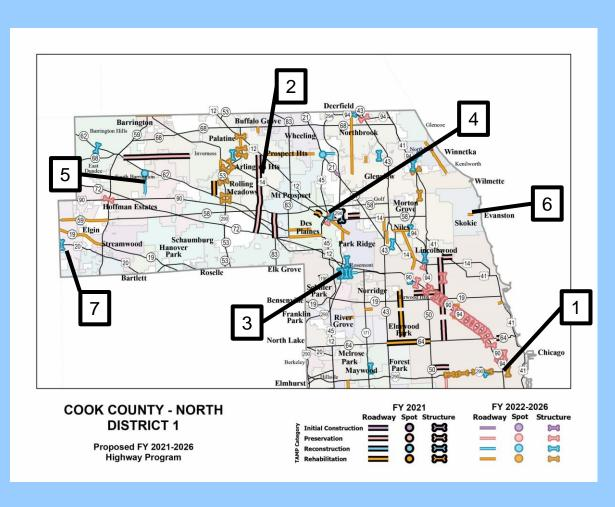
Arterial Pavement Preservation \$485M

Highway Safety Improvements \$ 70M



DISTRICT 1

NORTH COOK COUNTY HIGHLIGHTED PROJECTS



FY2021

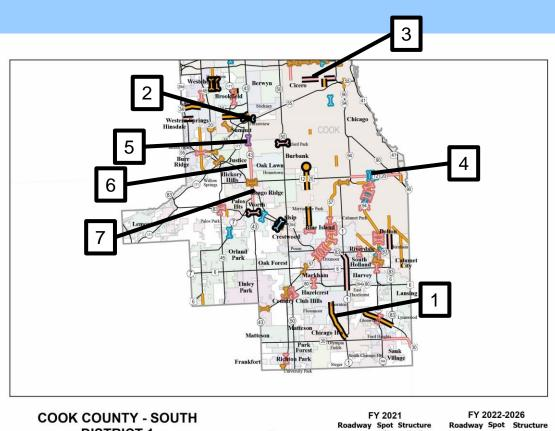
- 1. Interchange Reconstruction, Bridge Replacement: Jane Byrne Interchange \$626,000,000
- 2. Smart Overlay: Arlington Heights Rd: Palatine Rd to IL 72 \$5,455,000

- 3. 2.08 mi Reconstruction, Auxiliary Lanes, New Interchange: I-190 from Bessie Coleman Dr to I-90 \$450,000,000
- 4. 1.00 mi Additional Lanes: Willow Road from Des Plains River to Waterview \$19,000,000
- 5. 1.53 mi Additional Lane, Reconstruction: Barrington Rd from IL 62 to Central Rd \$15,375,000
- 6. Intersection Reconstruction: IL 58 at Niles Center and at US 41 \$4,204,000
- 7. Interchange Reconstruction: US 20 at Shales Parkway \$45,000,000



DISTRICT 1

SOUTH COOK COUNTY HIGHLIGHTED PROJECTS



DISTRICT 1

Proposed FY 2021-2026 Highway Program

FY2021

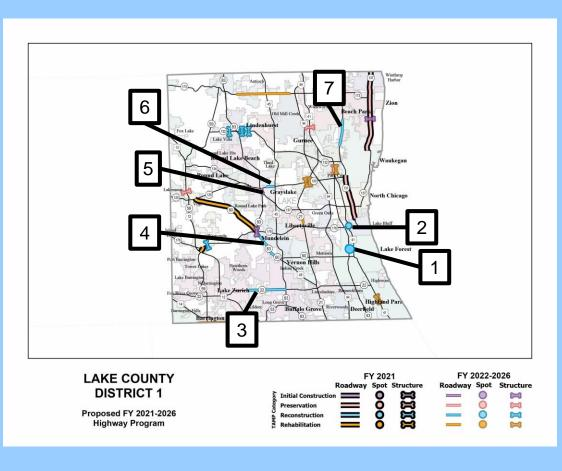
- 1. 3.62 mi Smart Overlay: Dixie Hwy from 183rd St to IL 1 \$4,532,000
- 2. Bridge Replacement: IL 43 at MWRDGC RR N of I-55 \$5,856,000

- 3. 4.08 mi Smart Overlay: Roosevelt Rd from Des Plaines to Belt Railway -\$5,000,000
- 4. Bridge Replacement, Railroad Separation Replacement, Intersection Reconstruction US 12/20 (95th St) at Stony Island Ave - \$58,700,000
- 5. Grade Separation: IL 43 at BRC Railroad \$75,000,000
- 6. 6.30 mi Smart Overlay: IL 43 from S of 62nd St to 111th St \$7,367,000
- 7. 6.05 mi Smart Overlay: IL 43 from 111th St to US 6 \$5,418,000



DISTRICT 1

LAKE COUNTY HIGHLIGHTED PROJECTS



FY2021

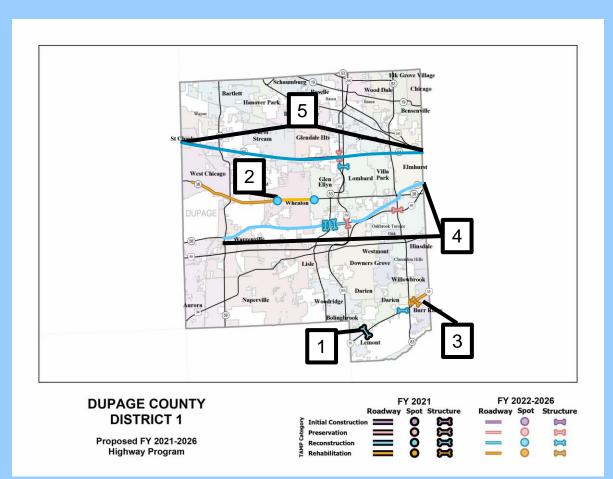
1. Pump Station #38 – US 41 at Deerpath Rd- \$12,550,000

- 2. 0.38 mi Additional Lanes, Interchange Reconstruction: US 41 at IL 176 \$37,200,000
- 3. 3.52 mi Additional Lanes: IL 22 from Quentin Rd to IL 83 \$52,000,000
- 4. 3.03 mi Additional Lanes, Grade Separation: IL 60/83 From IL 176 to CN Railroad \$94,372,000
- 5. Intersection Reconstruction: IL 83 from IL 120 to IL 137 and at Atkinson Road \$11,500,000
- 6. 0.77 mi Additional Lanes: IL 120 from Ashford to US 45 \$22,350,000
- 7. 2.55 mi Additional Lanes: IL 131 from Wadsworth Rd to Sunset Ave- \$43,800,000



DISTRICT 1

DUPAGE COUNTY HIGHLIGHTED PROJECTS



FY2021

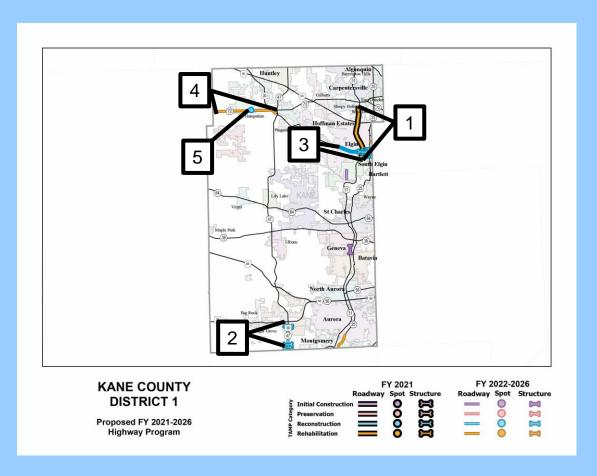
1. Bridge Replacement: I 55 at Lemont Rd - \$11,000,000

- 2. Intersection Reconstruction: IL 38 at Winfield Rd- \$6,000,000
- 3. 2.11 mi Reconstruction, New Bridge, Bridge Repair: IL 56 at IL 53 & W of IL 53 to W of I 355 \$18,973,000
- 4. 19.28 mi Smart Highway: IL 56 from IL 59 to IL 50 \$13,505,000
- 5. 25.78 mi Smart Highway: IL 64 from Kautz to IL 50 \$14,004,00



DISTRICT 1

KANE COUNTY HIGHLIGHTED PROJECTS



FY2021

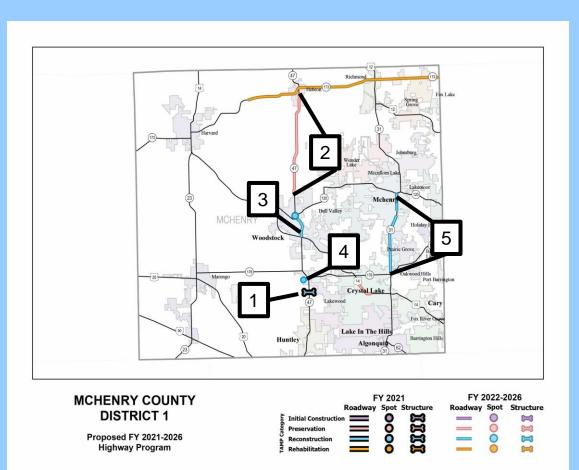
1. 5.64 mi Standard Overlay: IL 31 from Strom Dr to West Rd - \$3,837,000

- 2. 0.27 mi Additional Lanes: IL 47 from Cross St to Galena Rd \$52,680,000
- 3. Channelization, Bridge Replacement: US 20 from W of Randall Rd to E of Shales Parkway- \$79,100,000
- 4. 6.77 mi Standard Overlay: DeKalb County Line to Aurora Dr \$2,500,000
- 5. Intersection Reconstruction: IL 72 at State St/Getzelman Rd-\$2,500,000



DISTRICT 1

MCHENRY COUNTY HIGHLIGHTED PROJECTS



FY2021

- 1. Bridge Replacement: IL 47 at Kishwaukee River \$7,100,000
- 2. 8.43 mi Smart Overlay: IL 47 from Price Rd to IL 173 \$1,980,000

- 3. 2.00 mi Additional Lanes: IL 47 from N of IL 120 (McHenry Ave) to US 14 \$38,600,000
- 4. Intersection Reconstruction: IL 47 at IL 176 & at Pleasant Valley Rd\$35,000,000
- 6.31 mi Additional Lanes: IL 31 from S of IL 120 (Belvidere Rd) to N of IL 176 - \$75,250,000



Highway Program

IDOT MULTI-YEAR PLAN

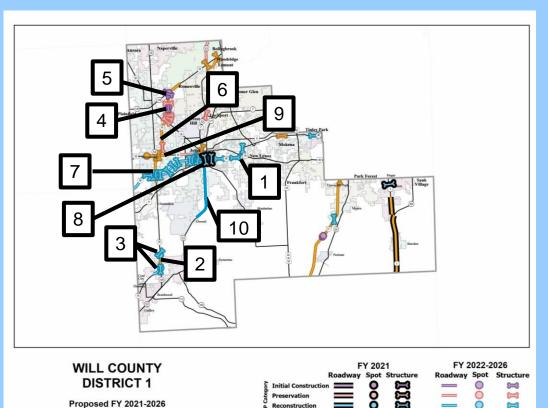
DISTRICT 1

WILL COUNTY HIGHLIGHTED PROJECTS

FY2021

1. Group A Bridges I-80 EB from Gardner St to Rowell Ave & WB I-80 over Richard St - \$41,618,429

- 2. 2.45 mi Add Aux Lanes/Reconstruction: I-55 from IL 129 to Lorenzo Rd- \$28,750,000
- 3. Interchange Reconstruction: I-55 at IL 129 at Lorenzo \$69,000,000
- 4. 2.52 mi Add Aux Lanes/Interchange Reconstruction: I-55 from I-80 to US 52 -\$61,000,000
- 5. Interchange Reconstruction: I-55 at Airport Rd/Lockport Rd \$70,000,000
- 6. Interchange Reconstruction: I-55 at IL 126 \$70,000,000
- 7. 16.00 mi Add Auxiliary Lanes, Bridge Replacement: I-80 from Ridge Rd to US 30 \$528,340,000
- 8. Interchange Reconstruction, New Bridge: I-80 at US 6 & Des Plaines River \$310,000,000
- 9. 2.5 mi Additional Lanes: US 52 from River Rd to Houbolt Rd \$76,000,000
- 10. 12.76 mi Channelization, Intersection Improvements: IL 53 from US 52 to Arsenal Rd \$38,500,000





DISTRICT 1

	Item Description	Unit	District 1
1	Concrete Pavement	CU YD	319,131
2	Binder Course	TON	232,425
3	HMA, E, F, D, SMA MIX	TON	549,666
4	HMA, all other	TON	2,037,743
5	Unbound Aggregate	CU YD	356,973
6	Earth Excavation	CU YD	449,251
7	Structure Excavation	CU YD	24,974
8	Structural Concrete	CU YD	67,732
9	Structural Steel	LB	9,879,532
10	Precast/Prestressed Beams	FT	1,120
11	Piling	FT	41.883
12	Noise Walls	SQ FT	0
13	Retaining Walls	SQ FT	118,291
14	Permanent Median Barrier Wall	FT	429
15	Drainage Pipe	FT	131,363
16	Traffic Signal Post & Mast Arms	EACH	935

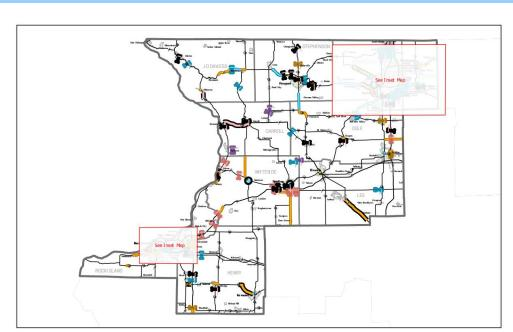
NOTE Estimates do not include quantities from previously awarded contracts.



REGION 2 DISTRICT 2



DISTRICT 2





REGION 2

Proposed FY 2021-2026

FY 2022-2026
Road way Spot Structure

FY 2021-2026 Programmed Improvements

Roadway Maintenance	
Interstate NHS (miles)	20
Non-Interstate NHS (miles)	91
Non-NHS Marked (miles)	74
Non-NHS Unmarked (miles)	0
Bridges	
Interstate NHS (Sq. Ft.)	844,104
Non-Interstate NHS (Sq. Ft.)	240,588
Non-NHS Marked (Sq. Ft.)	45,690
Non-NHS Unmarked (Sq. Ft.)	43,167
Safety/System Modernization	
Interstate NHS (miles)	0
Non-Interstate NHS (miles)	3
Non-NHS Marked (miles)	1
Non-NHS Unmarked (miles)	0
Safety Locations (number)	29
System Expansion	
Interstate NHS (miles)	4
Non-Interstate NHS (miles)	13
Non-NHS Marked (miles)	1
Non-NHS Unmarked (miles)	0
New Bridges (Sq. Ft.)	4,566
Preservation	
Roads & Bridges (\$M)	54.776

= \$1.0B

For Construction, Engineering, Land Acquisition, and Utilities



DISTRICT 2

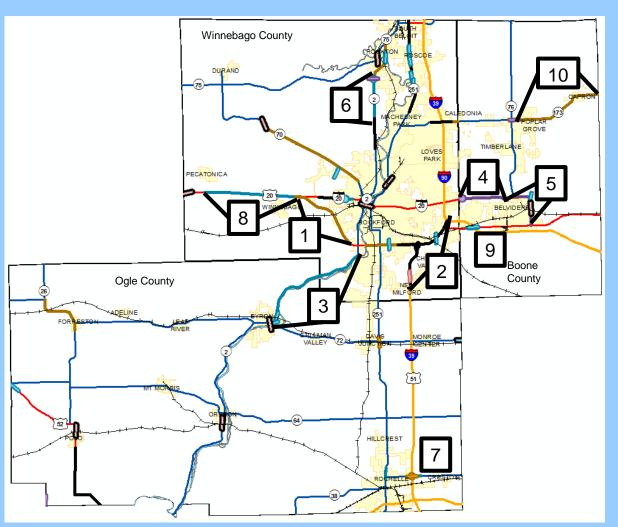
Approximate Construction Costs by Improvement Type

Bridge Rehabilitation/Repair/Maintenance	\$66.9M
Bridge Replacement	\$485.6M
Culvert Replacement/Repair	\$22.0M
Reconstruction	\$401.0M
Resurfacing	\$137.0M
Pavement Preservation	\$23.9M
Miscellaneous Safety Improvements	\$20.4M
Districtwide ADA Improvements	\$4.6M



DISTRICT 2

ROCKFORD AREA HIGHLIGHTED PROJECTS



FY2021

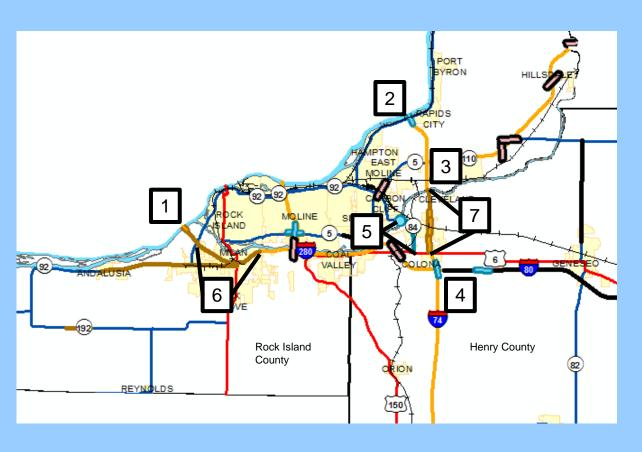
1. 6.7 mi Resurfacing: US 20 from Falconer Rd to Simpson Rd - \$14,500,000

- 2. 4.26 mi Reconstruction: I-39 from Blackhawk Rd to I-90, US 20 from I-39 to Kishwaukee River & Harrison Ave from Bell School Rd to I-39 \$177,700,000
- 3. 10.6 mi Reconstruction: IL 2 from Byron to Rockford \$55,000,000
- 4. 4.0 mi Reconstruction: US Bus 20 from Rockford to Belvidere \$42,000,000
- 5. 4.5 mi Reconstruction: US Bus 20 (Belvidere Bypass) \$35,750,000
- 6. 3.3 mi Reconstruction: IL 2 from Latham Rd to Roscoe Rd \$20,000,000
- 7. Interchange Reconstruction: I-39 at IL 38 east of Rochelle \$17,200,000
- 8. 7.5 mi Reconstruction: US 20 from Pecatonica Rd to Falconer Rd \$17,000,000
- 9. 0.8 mi Reconstruction: US 20 from Wheeler Rd to Ipsen Rd \$15,280,000
- 10. 8.0 mi Resurfacing: IL 173 from IL 76 to McHenry County Line \$13,900,000



DISTRICT 2

QUAD CITIES AREA HIGHLIGHTED PROJECTS



FY2021

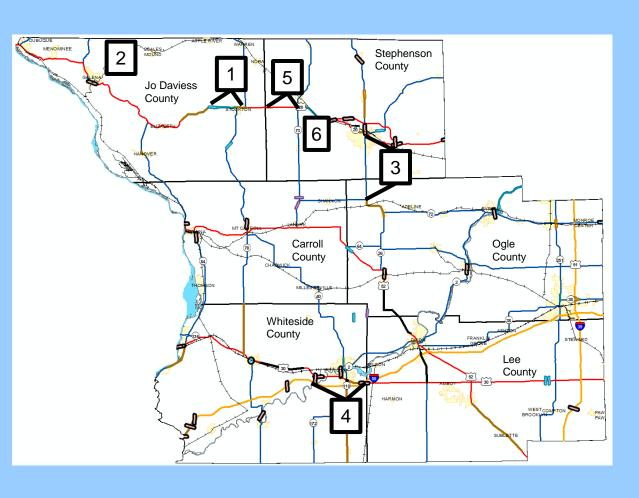
1. Bridge Deck Replacement & Painting: I-280 over the Mississippi River; with 1.26 mi Resurfacing: I-280 from Mississippi River to IL 92 - \$41,000,000

- 2. Bridge Replacement: I-80 over the Mississippi River \$245,000,000
- 3. Bridge Deck Replacement: I-80 over the Rock River \$22,000,000
- 4. Bridge Replacement: I-80 at I-74 \$14,500,000
- 5. 2.4 mi Reconstruction: IL 84 thru Colona \$10,000,000
- 6. 4.42 mi Resurfacing: I-280 from IL 92 to Milan Beltway \$9,000,000
- 7. 3.0 mi Resurfacing: I-80 from the Rock River to US 6 \$8,600,000



DISTRICT 2

RURAL AREA HIGHLIGHTED PROJECTS



FY2021-2026

- 1. 4.1 mi Reconstruction: Logemann Rd to Rush St in Stockton \$22,900,000
- 2. I.I mi Reconstruction: Gear St to Main St in Galena \$20,400,000
- 3. 5.9 mi Reconstruction: IL 26 from south of Freeport to IL 72 \$16,000,000
- 4. 8.33 mi Resurfacing: I-88 from Elkhorn Creek to US 30 \$14,300,000
- 5. 4.63 mi Reconstruction: US 20 from Rees Rd to Flansburg Rd \$10,000,000
- 6. Intersection Reconstruction: US 20 at IL 73 \$6,100,000



REGION 2 DISTRICT 3



DISTRICT 3

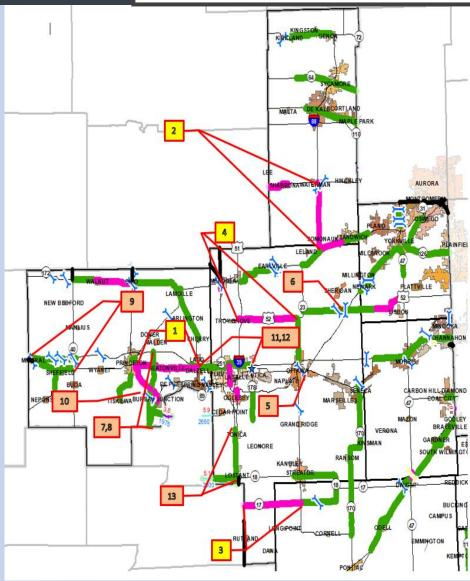
Approximate Construction Costs by Improvement Type

Bridge Rehabilitation/Repair/Maintenance	\$22.20M
Bridge Replacement	\$167.00M
Culvert Replacement/Repair	\$9.60M

Reconstruction	\$266.60M
Resurfacing	\$472.5M
Pavement & Structure Preservation	\$43.82M
Miscellaneous Safety Improvements	\$39.55M
Districtwide ADA Improvements	\$2.62M



DISTRICT 3



DeKalb, Bureau, & LaSalle Counties

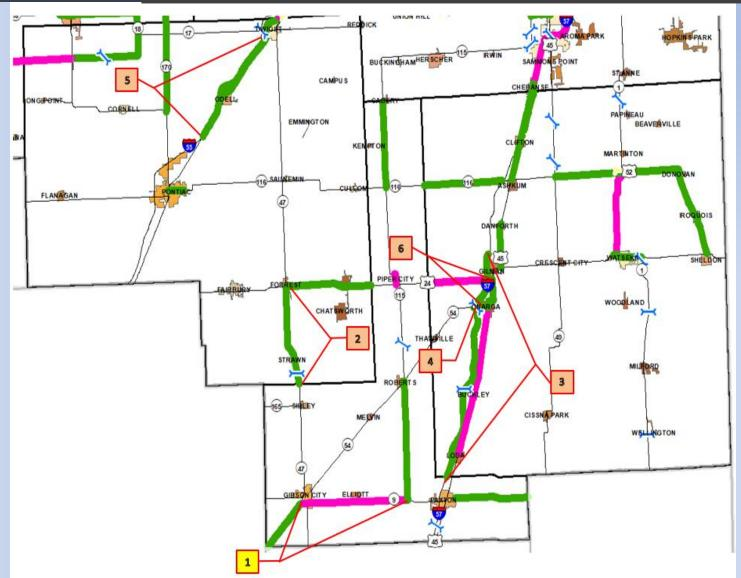
FY2021 Highlighted Projects (construction costs)

- 1) Resurfacing: US 6 from IL 26 to IL 89 \$6,000,000
- 2) Resurfacing: IL 23 from US 30 in Waterman to US 34 \$5,700,000
- 3) Resurfacing: IL 17 from IL 251 in Wenona to IL 23 \$6,500,000
- 4) Resurfacing: US 52 from 0.5 miles west of I-39 to IL 23 \$5,800,000

- 5) Bridge Replacement: US 6/IL 71 over the Fox River in Ottawa \$5,700,000
- 6) Bridge Replacement: US 52 over the Fox River 2.1 miles west of IL 71
- 7) Resurfacing: I-180 from IL 29 to 0.6 miles east of IL 26 in Hennepin \$7,000,000
- 8) Resurfacing: I-180 from I-80 to IL 29 \$25,900,000
- 9) Resurfacing: I-80 from Henry County line to east of IL 40 \$ 25,000,000
- 10) Bridge Replacement: I-180 over Bureau Creek 1.2 miles south of IL 26 interchange \$6,100,000
- 11) Resurfacing: I-80 from west of IL 89 to 0.7 miles west of IL 251 \$10,500,000
- 12) Resurfacing: I-80 from east of IL 351 to 0.3 miles west of IL 178 \$10,000,000
- 13) Resurfacing: I-39 from Marshall County line to 0.4 miles north of CH 54 \$16,000,000



DISTRICT 3



Livingston, Ford, & Iroquois Counties

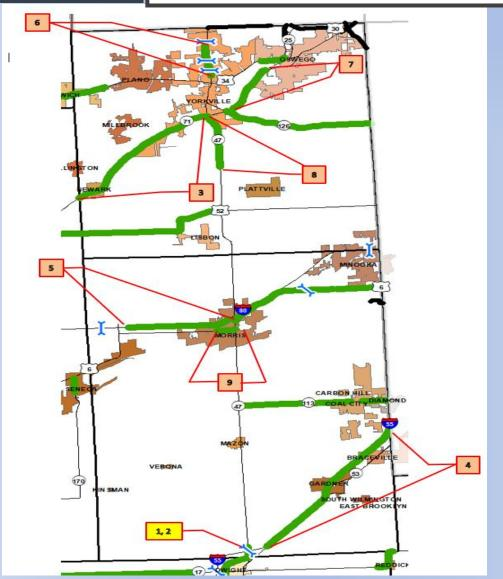
FY2021 Highlighted Projects (construction costs)

1) Resurfacing: IL 9 from IL 47 in Gibson City to IL 115 - \$5,600,000

- 2) Resurfacing: IL 47 from US 24 in Forest to Ford County line \$5,100,000
- 3) Resurfacing: I-57 from the Ford County line to 2.4 miles north of US 24 \$60,000,000
- 4) Bridge Replacement: I-57 at IL 54 interchange in Onarga \$5,400,000
- 5) Resurfacing: I-55 from north of Wolf Creek to 1.8 miles south of IL 17 \$28,000,000
- 6) Reconstruction: US 45 from US 24 to IL 54 \$7,800,000



DISTRICT 3



Kendall & Grundy Counties

FY2021 Highlighted Projects (construction costs)

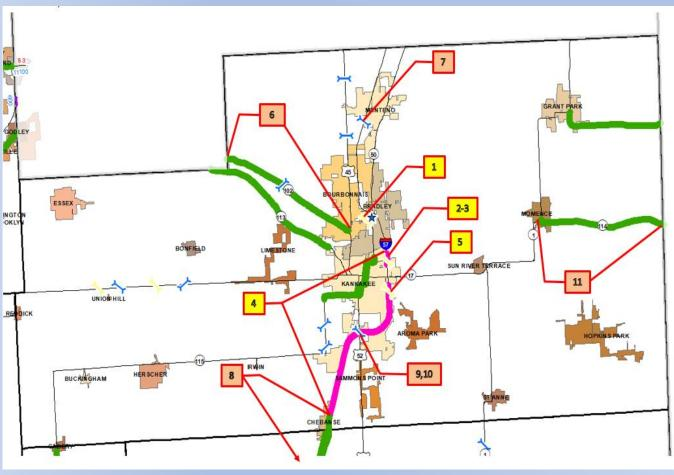
- 1) Bridge Replacement: I-55 at the IL 47 interchange in Dwight \$6,500,000
- 2) Reconstruction: IL 47 over I-55 in Dwight \$5,500,000

- 3) Resurfacing: IL 71 from LaSalle County line to 0.2 miles west of IL 47 in Yorkville \$6,500,000
- 4) Resurfacing: I-55 from 1.2 miles north of IL 47 to Gardner Rd in Gardner \$11,000,000
- 5) Resurfacing: I-80 from east of the Seneca Interchange to west of IL 47 \$14,500,000
- 6) Add Lanes/Reconstruction: IL 47 from south of Galena Rd to Kennedy Rd in Yorkville \$30,000,000
- 7) Add Lanes/Reconstruction: IL 71 from 0.5 miles east of IL 126 to west of Orchard Rd west of Oswego \$37,000,000
- 8) Add Lanes/Reconstruction: IL 47 from IL 71 to Caton Farm Rd \$38,000,000
- 9) Add Lanes/Reconstruction: US 6 from Lakewood Dr to IL 47 in Morris \$15,000,000



DISTRICT 3

Kankakee County



FY2021 Highlighted Projects (construction costs)

- 1) Bridge Replacement: Armour Rd over ICG RR \$5,400,000
- 2) Bridge Replacements: I-57 over Norfold Southern RR, Ditch and Grinnell Rd, North of IL 17 \$13,000,000
- 3) Reconstruction: I-57 from 0.7 miles north of IL 17 to 0.8 miles south of North St in Kankakee
- 4) Resurfacing: I-57 from 0.7 miles north of Iroquois County line to 0.8 miles north of the Kankakee River bridges \$21,000,000
- 5) Bridge Replacement: I-57 under Waldron Rd \$9,000,000

- 6) Resurfacing: IL 102 from Will County line to US 45/52 in Bourbonnais \$5,000,000
- 7) Interchange Reconstruction: Manteno Rd over I-57 \$25,000,000
- Resurfacing: I-57 from 0.7 miles north of Iroquois County line to 0.5 miles north of Clifton \$11,000,000
- 9) Bridge Replacement: I-57 at US 45/52 interchange in Kankakee \$7,500,000
- 10) Interchange Reconstruction: I-57 at US 45/52 interchange in Kankakee \$22,000,000
- 11) Reconstruction: IL 114 from IL 1/17 to the Indiana State Line \$19,100,000



Estimates of Material Quantities for 2021 Construction Season

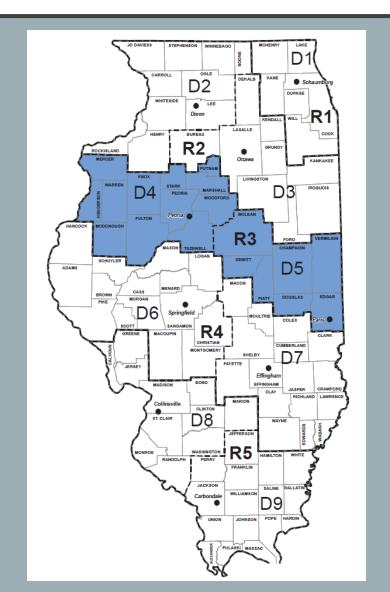
	Item Description	Unit	District 2	District 3
1	Concrete Pavement	CU YD	17482	20340
2	SMA	TON	0	0
3	HMA, E and F surface	TON	10869	28740
4	HMA, all other	TON	241013	525590
5	Unbound Aggregate	CU YD	36132	137160
6	Earth Excavation	CU YD	22335	68000
7	Structure Excavation	CU YD	25	5200
8	Structural Concrete	CU YD	12974	8900
9	Reinforcing Steel	LB	3184750	2550600
10	Structural Steel	LB	0	1700740
11	Precast/Prestressed Beams	FT	0	5300
12	Piling	FT	0	6900
13	Noise Walls	SQ FT	0	0
14	Retaining Walls	SQ FT	0	10000
15	Permanent Median Barrier Wall	FT	3976	3200
16	Drainage Pipe	FT	8597	13740
17	Traffic Signal Post & Mast Arms	EACH	14	44

NOTE: Estimates are based on projections from November 2020 through June 2021 lettings.

NOTE Estimates do not include quantities from previously awarded contracts.

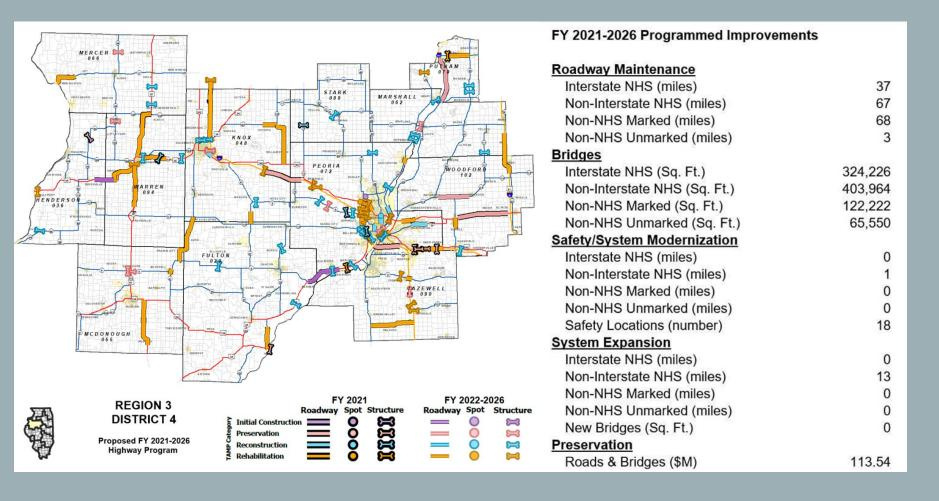


REGION 3 DISTRICT 4





DISTRICT 4



= \$1.34B

For Construction, Engineering, Land Acquisition, and Utilities



DISTRICT 4

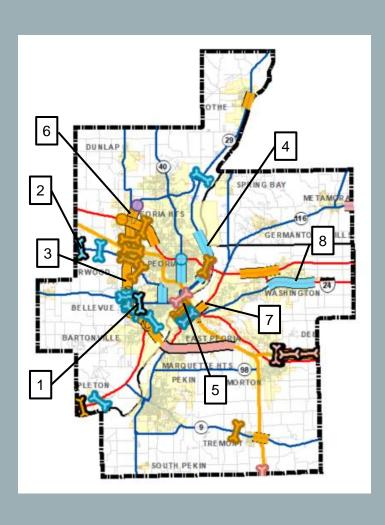
<u>Approximate Construction Costs by Improvement Type</u>

Bridge Rehabilitation/Repair/Maintenance	\$192.5M
Bridge Replacement	\$348.8M
Culvert Replacement/Repair	\$ 7.8M
Reconstruction & Expansion	\$289.9M
Resurfacing	\$292.6M
Pavement & Bridge Preservation	\$113.5M
Miscellaneous Safety & ADA Improvements	\$ 29.4M



DISTRICT 4

PEORIA AREA HIGHLIGHTED PROJECTS



FY 2021 Remaining Projects

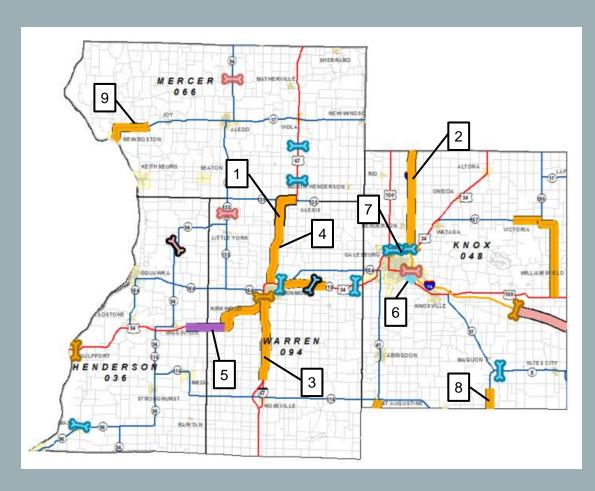
- Replacement of structure carrying IL 116 (Harmon Highway) over BNSF RR, UP RR & Kickapoo Creek (\$25M)
- 2. Replacement of structure carrying IL 8 over BNSF RR at Edwards (\$13M)

- 3. 14.2 mi Resurfacing on I-474 (including ramps) and various bridge repairs/replacements from I-74 to the Illinois River (\$56.4M)
- 4. 2.9 mi Widening, Resurfacing & turn lanes on IL 29 from north of Gardner Ln to north of McClugage bridge (\$54.5M)
- 5. Replacement of structure carrying IL 8/IL 116 (Cedar St Extension) over Tazewell & Peoria RR, with adjacent resurfacing, interchange reconstruction & bridge rehabilitations (\$55.9M)
- 6. 9.6 mi Resurfacing on IL 6 (including ramps) from north of US 150 to south of I-74 and bridge rehabilitation (\$19.3M)
- 7. I.0 mi of Pavement Replacement on US 24/IL29/IL I 16 (Main St) in East Peoria from north of Wesley Rd to south of Camp St (\$13M)
- 8. 3.8 mi of Pavement Replacement and Resurfacing on US 24 (Business) from west of Legion Rd to east city limits of Washington (\$43M)



DISTRICT 4

D4 WEST HIGHLIGHTED PROJECTS



FY 2021 Remaining Projects

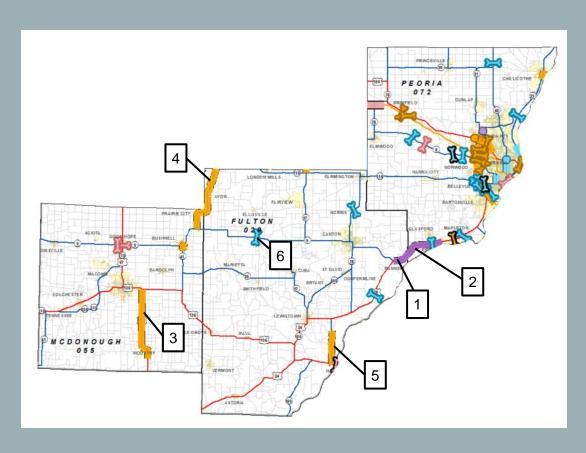
1. 4.6 mi Widening & Resurfacing on US 67 from IL 135 to 270th Ave (March 2021 letting, low bid \$11.8M)

- 2. 13.5 mi of Resurfacing on I-74 from north of Woodhull to north of US 34 (\$33M)
- 3. 8.7 mi Resurfacing on US 67 south of Monmouth from US 34 junction to north of the Roseville Bypass (\$15.8M)
- 4. 7.2 mi Widening & Resurfacing on US 67 from north of 270th Ave to US 34 in Monmouth (\$25M)
- 5. 4.6 mi of Expansion to 4 lanes on US 34 from Biggsville to Kirkwood (\$53.3M)
- 6. 2.2 mi Reconstruction of US 150 (Grand Avenue) in Galesburg (\$26M)
- 7. 4.0 mi Resurfacing & bridge replacements on US 34 from west of US 150 to east of I-74 at Galesburg (\$36M)
- 8. 3 mi Widening & Resurfacing on IL 97 from south of Littlers Creek to IL I16 (\$10M)
- 9. 5.4 mi Resurfacing on IL 17 from New Boston to Bryant Rd (\$4.5M)



DISTRICT 4

PEORIA, FULTON & MCDONOUGH COUNTIES HIGHLIGHTED PROJECTS



FY 2021 Remaining Projects

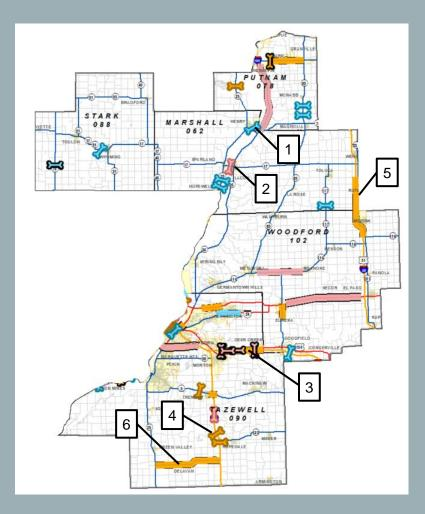
1. Replacement of structure carrying US 24 over Copperas Creek at Banner (\$10M)

- 2. 8.1 mi of Expansion to 4 lanes on US 24 from Banner to Kingston Mines (\$101M)
- 3. 10.8 mi Widening & Resurfacing on US 67 from US 136 to Industry (\$32M)
- 4. 5.4 mi Widening & Resurfacing on IL 41 from IL 116 to IL 9 (\$24M)
- 5. 5.2 mi Resurfacing on IL 78/IL 97 from south of N Clark Rd to US 136 (\$6.2M)
- 6. Replacement of structure carrying IL 9 over Spoon River 1.0 mi south of Blyton (\$17M)



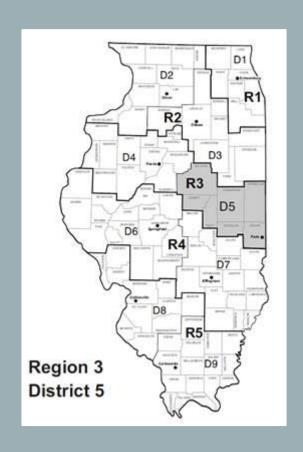
DISTRICT 4

D4 EAST HIGHLIGHTED PROJECTS

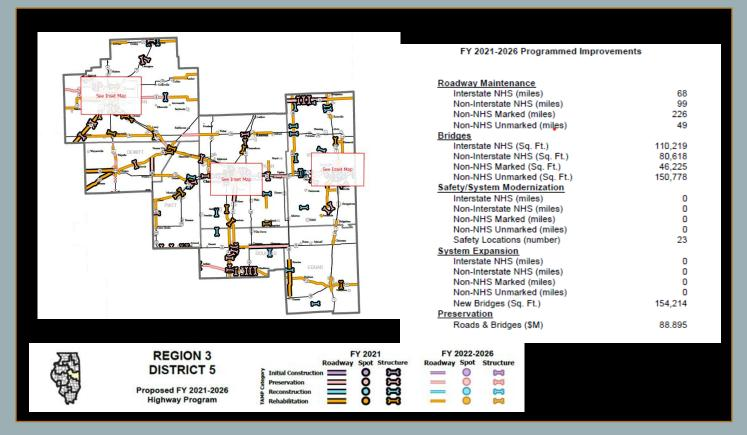


- 1. Replacement of structure carrying IL 18 over the Illinois River at Henry (\$108M)
- 2. Paint/Rehabilitation to structure carrying IL 17 over the Illinois River at Lacon (\$9M)
- 3. 6.5 mi Resurfacing on I-74 from east of Morton to Woodford Co. line (\$15M)
- 4. Superstructure Replacement on structure carrying I-155 over the Mackinaw River (\$14.5M)
- 5. 10.9 mi Resurfacing on I-39 from 1.0 mi north of IL 116 in Woodford Co. to 2 mi south of IL 17 in Marshall Co. (\$27.3M)
- 6. 10 mi of Resurfacing on IL 122 from IL 29 to I-155 (\$8.5M)

MULTI-YEAR PROGRAM FY2021-2026 REGION 3 / DISTRICT 5



MYP FY21-26 DISTRICT 5



=\$831M

For Construction, Engineering, Land Acquisition, and Utilities

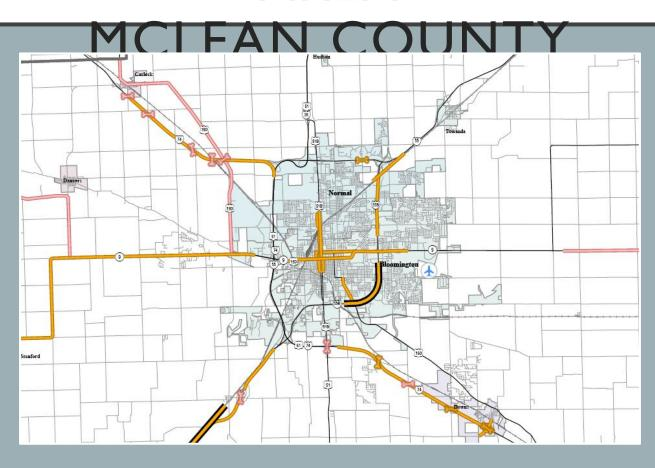
MYP FY21-26 DISTRICT 5

Approximate Construction Costs by Improvement Type

Bridge Rehabilitation/Repair/Maintenance	\$109.7 M
Bridge Replacement	\$56.6 M
Culvert Replacement/Repair	\$ 8.3 M
Reconstruction	\$235.0 M
Resurfacing (includes ADA)	\$333.5 M
Pavement Preservation	\$30.7 M
Miscellaneous Safety Improvements	\$18.3 M
Miscellaneous (PE/LA/UT/CE)	\$38.9 M

MYP FY21-26

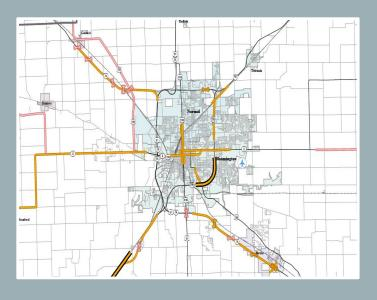
BLOOMINGTON/NORMAL AREA



MYP FY21-26 - MCLEAN

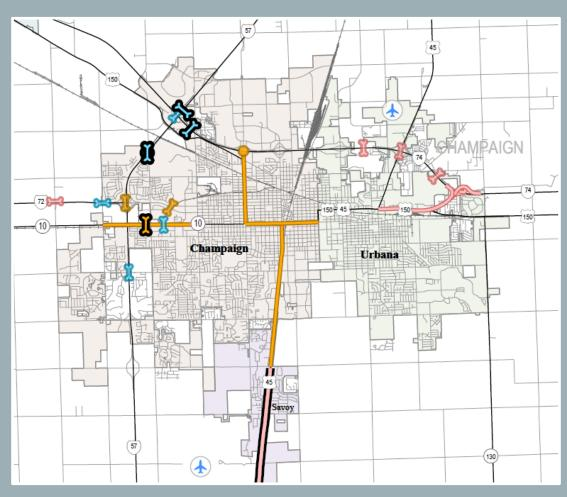
FY2021 Highlighted Projects (construction costs)

- Resurfacing: I-55 Bus from W of Commerce Parkway to 0.1 mile north of East Washington Street \$6,500,000
- Resurfacing: Old Rte 66 from Logan County line to Shirley \$5,320,000
- Bridge Deck Overlay: I-39 at Mackinaw River north of Hudson \$3,500,000



- Resurfacing: I-55 Bus from Clearwater Avenue to Old Route 66 in Bloomington -\$4,425,000
- Resurfacing: ILL 9 from east of I-74 to Royal Pointe Drive and from Locust Street to Towanda Avenue in Bloomington-\$8,995,000
- Resurfacing: I-55 from Logan County line to 1.8 mile east of Shirley-\$14,085,000
- Resurfacing/Widening: US 51 Bus from College Avenue in Normal to Olive Street in Bloomington-\$18,000,000
- Resurfacing: I-55 from 1.8 miles south of Shirley to I-55/I-74 Interchange southwest of Bloomington \$5,750,000
- Resurfacing/Bridge Deck Overlay: I-74 from TR 90 south of Carlock to I-55 north of Normal - \$13,520,000
- Resurfacing/Bridge Deck Overlay: I-74 from US 51 south of Bloomington to CH 36 interchange at Downs - \$9,470,000
- Bridge New Deck: I-74 Under CH 29, CH 30 & CH 36 east of US 51 \$5,500,000
- Resurfacing: US 136 from South Joselyn St in Heyworth to US 150 \$7,000,000
- Resurfacing: US 150 Hemlock St in Leroy to Dewitt Co line \$4,360,000
- Resurfacing: ILL 9 from Arrowsmith Rd to Ford County line \$6,566,000

MYP FY21-26 CHAMPAIGN/URBANA AREA CHAMPAIGN COUNTY



MYP FY21-26 — CHAMPAIGN COUNTY

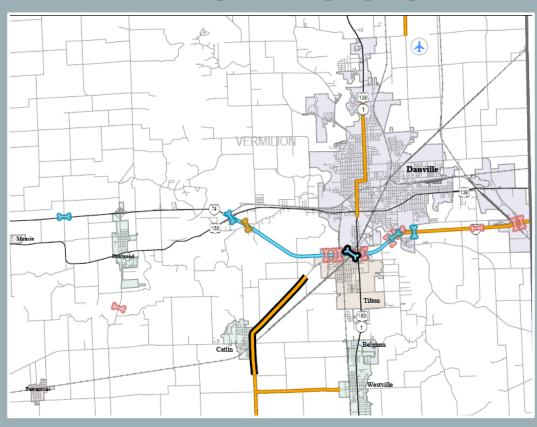


FY2021 Highlighted Projects, (construction costs)

• Interchange Reconstruction: I-57 at I-74 Interchange -\$121,000,000

- Resurfacing: I-57 from 0.3 miles north of US 36 to south of Sadorus Rd
 \$20,000,000
- Interchange Reconstruction: I-57 at I-74 Interchange -\$91,000,000
- Resurfacing/Bridge Deck Overlay: I-57 from 2 miles south of Thomasboro to US 136 at Rantoul - \$13,200,000
- Bridge Superstructure: I-72 over I-57 west of Champaign \$4,550,000
- Resurface/Widening/Signal Modernization: US 150 from I-74 interchange to ILL 10(Springfield Ave) in Champaign - \$15,500,000
- Resurfacing/Culvert Replacement: US 45 from I-57 at Pesotum to US 36 at Tuscola - \$11,000,0000
- Resurfacing: US 150 from Mansfield to Mahomet \$5,460,000

MYP FY21-26 DANVILLE AREA VERMILION COUNTY



MYP FY21-26 – VERMILION COUNTY

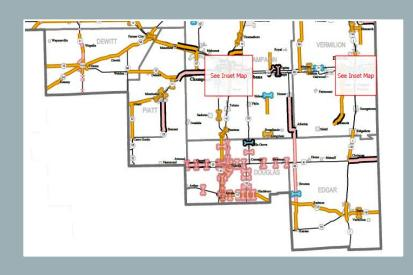


FY2022-2026 Highlighted Projects (construction costs)

- Bridge Replacement: I-74 Under Tilton Rd in Tilton \$4,500,000
- Pavement Preservation: ILL 9 from Ford Co Line to Hoopeston -\$3,900,000

- Reconstruction/Bridge Deck Overlay: I-74 from US 150 west of Danville to Vermilion River in Danville - \$31,500,000
- Resurfacing: I-74 from Vermilion River in Danville to Indiana State Line - \$9,649,000
- Bridge Replacement: I-74 over Griffin St & Stony Creek in Danville
 \$6,000,000
- Bridge Replacement: I-74 at Stony Creek 2.4 miles east of ILL 49 -\$4,600,000
- Bridge Replacement: I-74 under US 150 west of Danville -\$4,300,000
- Bridge Replacement: I-74 under Perrysville Rd in Danville -\$4,300,000
- Resurfacing/Culvert Replacement: ILL 1 from Iroquois County Line to 0.2 miles north of Rossville - \$5,330,000
- Resurfacing: ILL 49 from US 136(W) to US 150 west of Fithian -\$5,100,000
- Bridge Deck Overlay: I-74 at Lynch Rd Interchange \$5,000,000

MYP FY21-26 DEWITT, PIATT, DOUGLAS & EDGAR COUNTIES



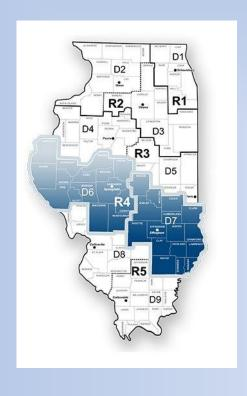
FY2021 Highlighted Projects (construction costs)

- Resurfacing: ILL 10 from Logan County Line to Van Buren Street in Clinton - \$4,360,000
- Resurfacing: ILL 54 from Logan Co line to 0.3 mi west of US 51 at Clinton - \$4,230,000
- Resurfacing/Safety Improvements: ILL 49 from 1800th Rd north of Brocton to NCL of Kansas - \$8,600,000

- Resurfacing: ILL 10 from ILL 48 at Weldon to I-72 \$7,000,000
- Resurfacing: ILL 54 from ILL 10 in Clinton to ILL 48 \$5,500,000
- Resurfacing/Culvert Replacement: US 45 from I-57 at Pesotum to US 36 at Tuscola - \$11,000,0000
- Resurfacing: ILL 49 from US 136(W) to US 150 west of Fithian \$5,100,000
- Resurfacing: US 150 from Mansfield to Mahomet \$5,460,000
- Resurfacing/Bridge Deck Overlay: I-57 from Coles County Line to 0.3 miles north of US 36 -\$19,550,000
- Resurfacing: I-57 from 0.3 miles north of US 36 to south of Sadorus Rd
 \$20,000,000
- Resurfacing/Culvert Replacement: US 45 from I-57 at Pesotum to US 36 at Tuscola \$11,000,000
- Resurfacing: US 150/ILL 1 from Moss Rd to 0.5 miles south of Gibson Drive south of Paris \$5,900,000
- Resurfacing/Culvert Replacement: US 150 from Lower Terre Haute Rd to Indiana State Line - \$7,100,000
- Resurfacing: ILL 133 from Coles County Line to ILL 16 in Paris \$5,940,000
- Resurfacing: ILL 32 from ILL 48 to Cerro Gordo \$5,010,000



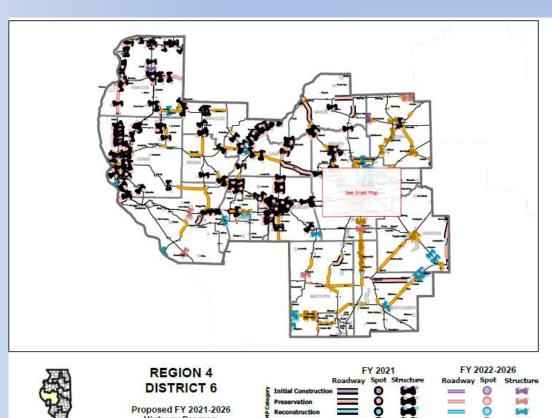
IDOT Multi-Year Plan Region 4





MYP FY 2021-2026 District 6

FY 2021-2026 Programmed Improvements



Roadway Maintenance		
Interstate NHS (miles)	33	
Non-Interstate NHS (miles)	146	
Non-NHS Marked (miles)	233	
Non-NHS Unmarked (miles)	26	
<u>Bridges</u>		
Interstate NHS (Sq. Ft.)	216,166	
Non-Interstate NHS (Sq. Ft.)	188,885	
Non-NHS Marked (Sq. Ft.)	112,755	
Non-NHS Unmarked (Sq. Ft.)	193,434	
Safety/System Modernization		= \$1.22B
Interstate NHS (miles)	0	For Construction,
Non-Interstate NHS (miles)	0	Engineering, Land
Non-NHS Marked (miles)	0	Acquisition, and Utilities
Non-NHS Unmarked (miles)	0	
Safety Locations (number)	35	
System Expansion		
Interstate NHS (miles)	6	
Non-Interstate NHS (miles)	4	
Non-NHS Marked (miles)	6	
Non-NHS Unmarked (miles)	0	
New Bridges (Sq. Ft.)	10,105	
<u>Preservation</u>		
Roads & Bridges (\$M)	112.395	



MYP FY 2021-2026 District 6

Approximate Construction Costs by Improvement Type

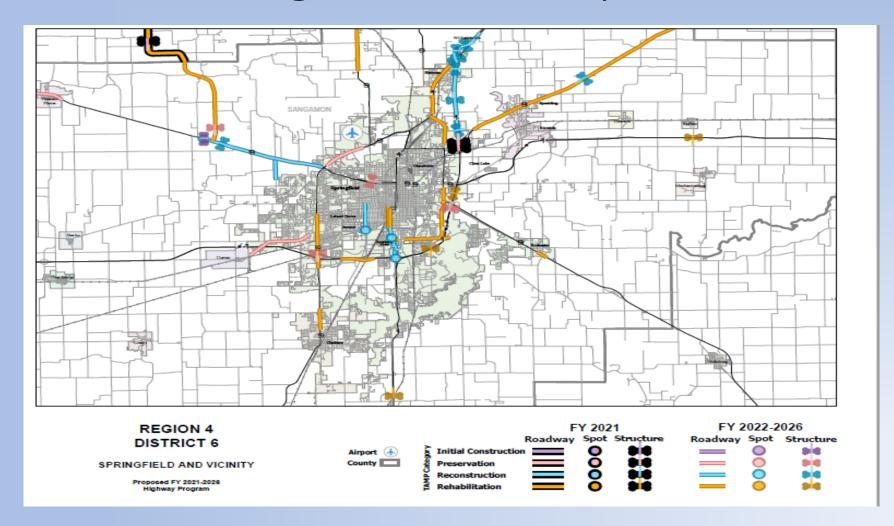
Bridge Rehabilitation/Repair/Maintenance \$49.500 M
Bridge Replacement \$198.070 M
Culvert Replacement/Repair \$8.785 M

Reconstruction \$393.060 M
Resurfacing \$379.425 M
Pavement & Structure Preservation \$112.395 M

Miscellaneous Traffic & Safety Improvements \$51.265 M



MYP FY 2021-2026 Springfield Area Sangamon County



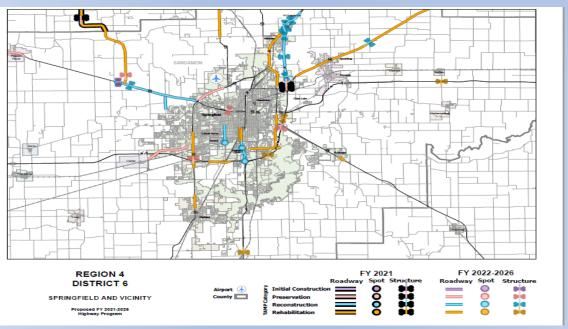


FY 2021-2026 – Springfield Area, Sangamon County

FY2021 Highlighted Projects (construction costs)

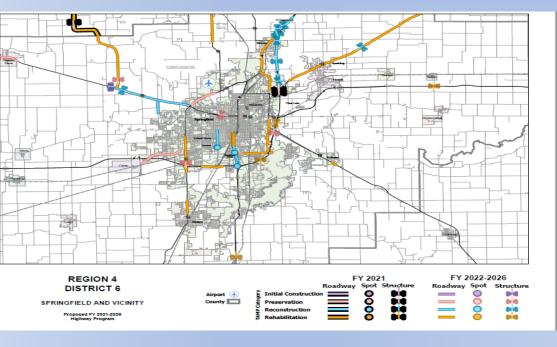
- Bridge Preservation: I-55 over IL 54 / Sangamon Ave & over IC RR 0.3 Mi N of III 54 / Sangamon Ave In Springfield \$4,200,000
- Bridge Rehabilitation: Sangamon River 2.7 Mi N of III 54 / Sangamon Ave \$1,500,000

- Reconstruction / Additional Lanes: I-55 from 0.5 mile North of Illinois 54/Sangamon Avenue in Springfield to 2.7 miles South of Illinois 123 in Williamsville - \$127,000,000
- Reconstruction / Additional Lanes: IL 97 from 0.5 mile West of IL 97/125
 Junction to 0.1 mile West of IL 4 in Springfield \$68,000,000
- Reconstruction / Additional Lanes: I-55 Business from I-72 to 0.1 mile North of Stanford Avenue in Springfield - \$37,800,000
- Intersection Reconstruction: IL 29 at Dirksen Parkway in Springfield -\$16,000,000
- Reconstruction: MacArthur Blvd from Wabash Ave / Stanford Avenue to South Grand Avenue in Springfield - \$15,000,000





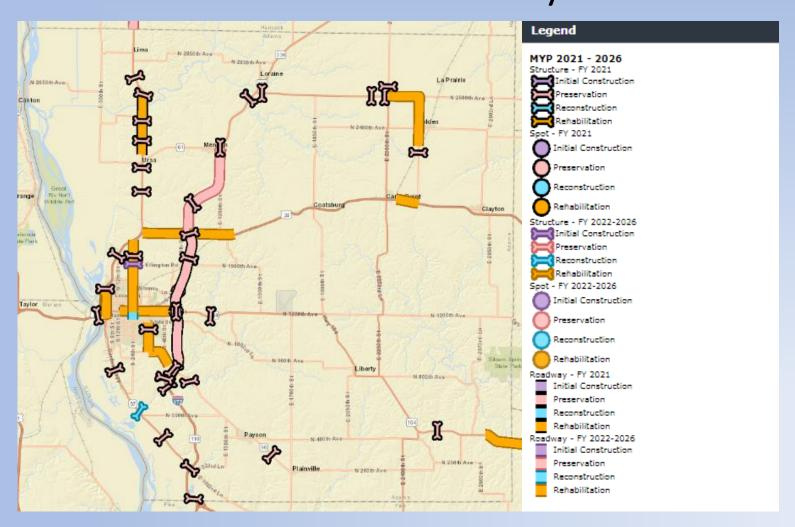
FY 2021-2026 – Springfield Area, Sangamon County



- Resurfacing: IL 29 from Menard County Line to 0.1 mile South of Andrew Road - \$7,250,000
- Resurfacing: Stevenson Dr: from 0.1 mile East of I-55 BUS (6th St) to Spaulding Bridge 0.3 mile East of I-55 & Dirksen Pkwy: from Stevenson Dr to 0.1 mile North (in Springfield) - \$5,700,000
- Resurfacing: IL 123 from IL 29 East of Athens to 0.6 mile West of I-55 -\$4,200,000
- Resurfacing: IL 54 from 0.1 mile West of Prairie School Rd to North of Bissell
 Rd in Springfield \$3,200,000

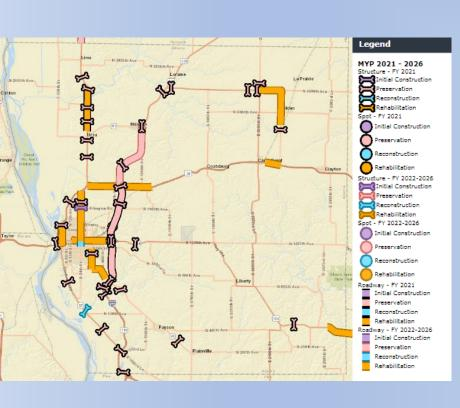


MYP FY 2021-2026 Quincy Area Adams County





MYP FY 2021-2026 – Quincy Area- Adams County



FY2021 Highlighted Projects

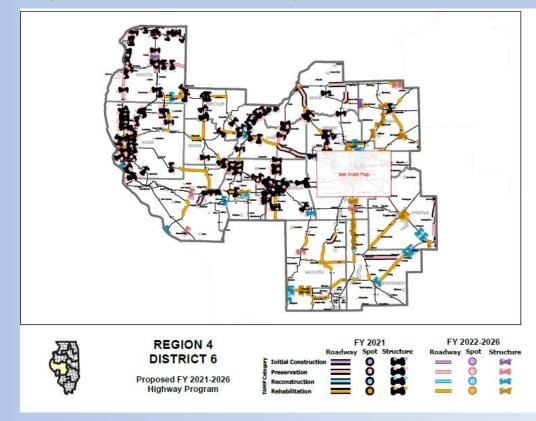
- Bridge Preservation/Repair: Quincy Memorial Bridge at Mississippi River -\$12,000,000
- Preservation: I-72 from 0.4 Mi N of ILL 96 to US 24 \$2,900,000
- Resurfacing: IL 96 from 0.1 Mi S of Bear Creek To S of Birch St In Ursa \$2,100,000

- Resurfacing: US 24 From Mississippi River Bridges to 0.1 Mi N of Gardner Park Dr & ILL 57: W of 4th St to Broadway St In Quincy & Ill 104: 3rd St to E of 4th St \$6,200,000
- Resurfacing: US 24 from 0.1 Mi E of ILL 96 (N) to E of Fowler 14th St in Quincy -\$6,000,000
- Resurfacing: IL 104 from 14th St in Quincy to 0.4 mile East of I-172 \$6,000,000
- Resurfacing: IL 104 from 0.2 Mi W of Fishhook Creek to ILL 107 \$5,100,000
- Bridge Replacement: Mill Creek at Marblehead \$3,650,000



MYP FY 2021-2026 District 6

Adams, Brown, Cass, Christian, Hancock, Logan, Macoupin, Mason, Menard, Montgomery, Morgan, Pike, Sangamon, Schuyler, & Scott Counties



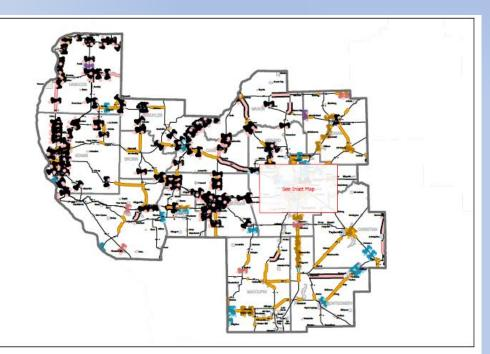


MYP FY 2021-2026 – District 6

FY2021 Highlighted Projects (construction costs)

- Resurfacing: I-72 from E of US 54 / ILL 107 Intchg To 0.6 Mi E of 290th Ave Overhead - \$14,000,000
- Resurfacing: I-72 from W of ILL 100 to 0.5 Mi W of Old Us 36 \$13,100,000

- Bridge Replacement: ILL 100 over Illinois River Bridge at Florence \$77,000,000
- Bridge Replacement: US 67 over Illinois River Bridge at Beardstown \$62,000,000
- Reconstruction: I-55 from -0.6 Mi N of ILL 48/127 to 1.3 Mi S of Waggoner -\$19,800,000
- Resurfacing: I-55 from 0.3 Mi S of Waggoner to 0.7 Mi S of Ch 17 (Mine Ave) At Farmersville Intchg - \$17,400,000
- Resurfacing: IL 16 from Jersey County Line to 0.3 mile West of IL 159 \$13,000,000
- Resurfacing: IL 48 from 0.9 mile Southwest of Old IL 48 (Spresser St) Southwest of Taylorville to Montgomery County Line - \$8,900,000











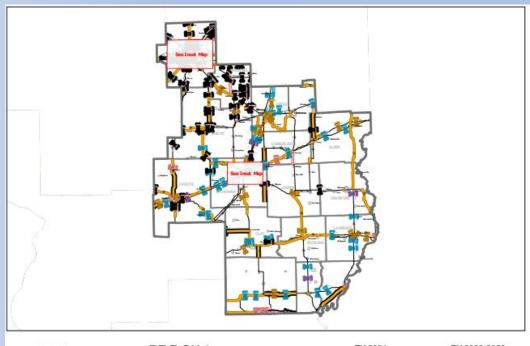








MYP FY 2021-2026 District 7



REGION 4 DISTRICT 7

Proposed FY 2021-2026 Highway Program FY 2021

Road way Spot Structure

Initial Construction

O

Reconstruction

Reconstruction

Rehabilitation

FY 2022-2026

Road way Spot Structure

O

Road way Spot Structure

FY 2021-2026 Programmed Improvements

Roadway Maintenance	
Interstate NHS (miles)	66
Non-Interstate NHS (miles)	266
Non-NHS Marked (miles)	188
Non-NHS Unmarked (miles)	60
<u>Bridges</u>	
Interstate NHS (Sq. Ft.)	218,334
Non-Interstate NHS (Sq. Ft.)	139,021
Non-NHS Marked (Sq. Ft.)	188,933
Non-NHS Unmarked (Sq. Ft.)	67,383
Safety/System Modernization	
Interstate NHS (miles)	0
Non-Interstate NHS (miles)	Ó
Non-NHS Marked (miles)	0
Non-NHS Unmarked (miles)	0
Safety Locations (number)	2
System Expansion	_
Interstate NHS (miles)	0
Non-Interstate NHS (miles)	ī
Non-NHS Marked (miles)	Ó
Non-NHS Unmarked (miles)	Ô
New Bridges (Sq. Ft.)	4.267
Preservation	4,207
	444.070
Roads & Bridges (\$M)	111.970

= \$1.04B

For Construction, Engineering, Land Acquisition, and Utilities



MYP FY 2021-2026 District 7

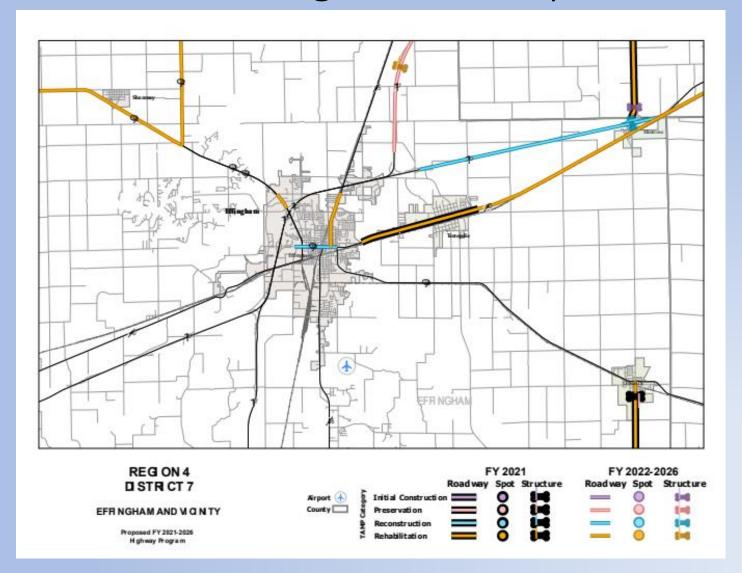
Approximate Construction Costs by Improvement Type

Bridge Rehabilitation/Repair/Maintenance	\$111.33M
Bridge Replacement	\$129.07M
Culvert Replacement/Repair	\$7.54M

Reconstruction	\$187.41M
Resurfacing	\$537.52M
Pavement & Structure Preservation	\$106.52M
Miscellaneous Safety Improvements	\$21.78M



MYP FY 2021-2026 Effingham County

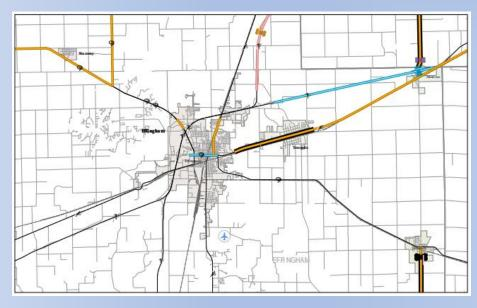




MYP FY 2021-2026 – Effingham County

FY2021 Highlighted Projects (construction costs)

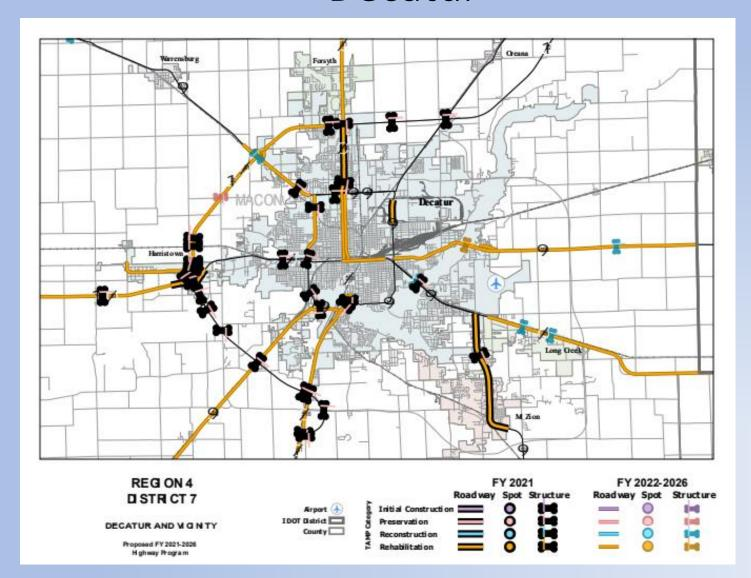
- Resurfacing: US 40 from Salt Creek to 1500th Ave East of Teutopolis-\$3,850,000
- Resurfacing: Dieterich Blacktop from Church Street in Dieterich to 2 miles
 North of the Effingham County Line \$7,722,000



- Reconstruction: I-70 from the Abandoned Railroad Bridge at Altamont to 0.8
 mile East of the Altamont Interchange \$14,000,000
- Rubblization: I-70 from 1 mile East of the I-57 Interchange to the Cumberland County Line - \$51,610,000
- Reconstruction and Add Lanes: US 40/ILL 33/ Fayette Avenue from West of Raney Street to East of Willow Street in Effingham - \$25,800,000
- Resurfacing: US 40 from 1500th Ave E of Teutopolis to the Cumberland County Line - \$3,900,000
- Resurfacing: US 45/3rd Street from South of I-57/70 EB Ramp to US 40 in Effingham - \$1,910,000
- Resurfacing and Realignment: US 45 from ILL 37 to Bible Grove Road -\$20,050,000
- Resurfacing: ILL 32 from the Shelby County Line to ILL 33 \$3,200,000

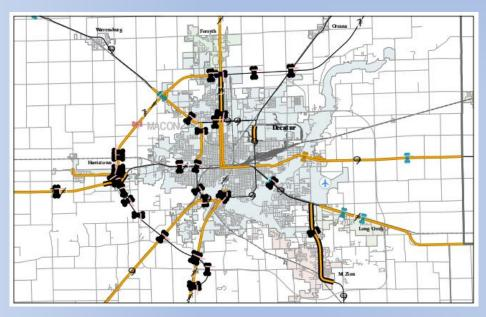


MYP FY 2021-2026 Decatur





MYP FY 2021-2026 — Decatur and Surrounding Area



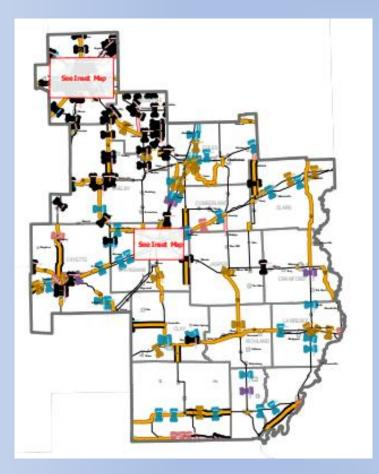
FY2021 Highlighted Projects (construction costs)

- Rubblization: I-72 from 4.4 miles West to 0.3 miles West of the Piatt County Line \$28,650,000
- Resurfacing: US 36 from I-72 to 0.2 mile West of Harristown Boulevard and US 51 from I-72 to 0.3 mile South of Cantrell Road West of Decatur (including Ramps) - \$6,780,000
- Resurfacing ILL 121 from US 36 to the South Corporate Limits of Mt
 Zion \$6,650,000
- Resurfacing: Old US Business 51 from I-72 to ILL 121 in Decatur -\$5,250,000

- Resurfacing: Old US Business 51 from ILL 121 to US 36 in Decatur -\$6,560,000
- Resurfacing and Superstructure Replacement: I-72 from the Sangamon County Line to US 51 at Forsyth - \$59,900,000
- Resurfacing: US 51 from the Dewitt county Line to I-72 in Decatur -\$19,510,000
- Resurfacing: IL 48 from 0.5 Miles North of US 51 to the Christian County Line - \$9,110,000
- Superstructure Replacement: ILL 105 at the William St Bridge over Lake
 Decatur \$9,210,000
- Resurfacing Old US Business 51 from Cleveland Ave in Decatur to 1.9
 Miles S of Elwin Road \$8,610,000



MYP FY 2021-2026 – District 7



FY2021 Highlighted Projects (construction costs)

- Resurfacing: I-64 from 7 miles West of US 45 to the White County Line -\$15,000,000
- Resurfacing: US 51 from 0.5 miles North of the Shelby County Line to the Christian County Line \$7,070,000
- Resurfacing: ILL 1 from West of Greathouse Creek in Mt Carmel to the Edwards County Line \$8,240,000
- Resurfacing: ILL 128 from Findlay Road to 0.2 mile North of 6th Street in Shelbyville - \$5,580,000
- Resurfacing: ILL 15 from East 9th Street in Fairfield to the Edwards County Line - \$7,680,000

- Interchange Reconstruction and Bridge Replacements: I-57 at the ILL 16
 Interchange East of Mattoon \$31,150,000
- Bridge Replacement: I-57 at Eastern Illinois Railroad 0.3 mile South of the Neoga Interchange and US 45 at the Neoga Interchange - \$18,350,000
- Resurfacing: US 50 from US 45 West of Flora to 0.2 miles East of ILL 250 at Sumner - \$25,940,000
- Resurfacing: US 51 from the Shelby County Line to 0.2 mile South of 9th
 Street in Ramsey \$4,530,000
- Resurfacing: ILL 1 from the Edgar County Line to ILL 33 \$21,540,000



IDOT MULTI-YEAR PLAN

REGION 5 DISTRICT 8



FY 21-26 MULTI-YEAR PLAN

\$1.82B

- > 266 MILES of ROADWAY MAINTENANCE
- > 924K SQ. FT. of BRIDGES
- > 13 SAFETY LOCATIONS
- > 17 MILES of SYSTEM EXPANSION
- > \$194M in PRESERVATION

REMAINING PROJECTS IN FY 21



- Clinton County: Bureau of Research Test Track next to US 50 from Crackerneck Rd. to Russland Rd. – \$4.5M
- Madison County: IL 3 / IL 111 Resurfacing (SO) from Alby St. to Broadway in Alton -\$5.5M
- Madison County: I-270 / IL 111 Interchange Reconstruction \$17M (Competitive Freight)
- St. Clair County: IL 15 Resurfacing (DO) & Bridge Repairs from Bluebird Ln. to IL 4 in Fayetteville \$3.8M
- **St. Clair County:** IL 3 Resurfacing (DO) from N. of Monsanto to Ruby St. in Cahokia \$6.5M

FY 22-26 EXPANSION PROJECTS



Madison County:

- I-270 over the Mississippi River New dual bridges & 6 lanes to Canal Bridge -\$242M
- I-270 from Canal Bridge to W. of IL 203 Widen to 6 lanes \$26M
- I-270 / IL 3 Interchange Reconstruction \$35M
- US 40 from Formosa Rd. to Bethany Ln. in Troy Widening \$25M

St. Clair County:

- I-64 from Greenmount Rd. to IL 158 Widen to 6 lanes \$34M
- US 50 Lebanon Bypass New 2 lane roadway \$33M
- IL 3 Connector from Collinsville Rd. to IL 203 –New 2 lane roadway \$56M
- Relocated IL 3 from Riverpark Dr. to Monsanto Ave. New 2 lane roadway \$90M
- Relocated IL 158 from IL 161 to IL 177 New 2 lane roadway \$16M
- Greenmount Rd. from IL 161 to IL 177 Additional lanes \$12M

FY 22-26 INTERSECTION / INTERCHANGE PROJECTS



- Clinton County:
- IL 160 at Wesclin High School Turn Lanes \$1.3M
- Madison County:
- IL 3 at Delmar & Pierce Roundabouts \$8M
- IL 3 at 20th St. in Granite City Pavement Replacement \$5.5M
- IL 111 at Chain of Rocks Rd. Intersection Reconstruction \$11M
- IL 159 at Beltline Rd. in Collinsville Intersection Reconstruction \$3M
- IL 162 at IL 157 Intersection Realignment \$14M
- St. Clair County:
- I-64 at IL 111 Interchange Reconstruction \$22M
- I-255 at Imbs Station Rd. & Davis Street Ferry Rd. New Interchange (Local Agency Project) - \$42.4M

FY 22-26 REHABILITATION PROJECTS



Bond County:

 I-70 from Madison Co. Line to west of Sugar Loaf Rd. – Pavement Rehabilitation & Bridge Repairs - \$33.7M

Jersey County:

US 67 from Fulkerson Dr. to Crystal Lake Rd. in Jerseyville – Pavement Replacement
 \$25M

Marion County:

I-57 from Jefferson Co. Line to IL 161 – Reconstruction & Bridge Repairs - \$35M

Madison County:

- IL 111 from Poag Rd. to Denham Dr. Pavement Replacement \$10M
- IL 140 from Monument to Annex in Alton Pavement Replacement \$25M
- IL 3 from New Poag Rd. to Industrial Dr. Pavement Replacement \$35M

Randolph County:

• IL 3 & IL 150 – Pavement Replacement in Various Locations - \$54.2M

FY 22-26 REHABILITATION PROJECTS



St. Clair County:

- I-55/64 from PSB to I-64 Interchange Pavement Replacement & Bridge Repairs \$59M
- I-255 from IL 15 to IL 157 Pavement Rehabilitation & Bridge Repairs \$43M
- I-255 from IL 157 to IL 3 at Dupo Pavement Rehabilitation & Bridge Repairs \$31.5M
- IL 13 from IL 157 to 23rd St. in Belleville Rehabilitation \$55M
- IL 177 from County Rd. to Mine Rd. Pavement Replacement \$11M

St. Clair & Monroe Counties:

• I-255 from IL 3 at Dupo to IL 3 (Columbia) – Pavement Rehabilitation & Bridge Repairs - \$30M

St. Clair & Madison Counties:

• I-55/70 from west of IL 203 to Fairmont Ln. – Pavement Rehabilitation & Bridge Repairs -\$41.5M

Washington County:

 I-64 from west of Beaver Pond Creek to west of CH 11 – Pavement Rehabilitation & Bridge Repairs - \$35M





IDOT MULTI-YEAR PLAN

REGION 5 DISTRICT 9



FY 21-26 MULTI-YEAR PLAN

\$1.13B

- > 423 MILES of ROADWAY MAINTENANCE
- > 679K SQ. FT. of BRIDGES
- > 10 SAFETY LOCATIONS
- > 25 MILES of SYSTEM EXPANSION
- > \$167M in PRESERVATION

REMAINING PROJECTS IN FY 21



- Jefferson County: I-57 Structure replacements (4) near Dix \$13M
- Jackson County: IL 13 / IL 127 RCUT construction at Ava Rd. and Grange Hall Rd. north of Murphysboro \$6M
- Jackson County: US 51 Resurfacing (SO) & 4' safety shoulders from IL 14 to Industrial Park Rd. north of Carbondale \$9M
- Franklin County: IL 148 Resurfacing (SO) from south of IL 154 to IL 14 \$1M
- Saline County: IL 13 Resurfacing (SO) from Carrier Mills Rd. to Poplar St. in Harrisburg with RCUT construction at Carrier Mills Rd. \$6.6M
- Hamilton County: IL 14 Resurfacing (SO) from Franklin Co. line to Marshall Ave. in McLeansboro and IL 142 around the McLeansboro square \$4M
- Jackson County: IL 149 / IL 127 and 5th St. Intersection Reconstruction in Murphysboro \$1.2M

FY 22-26 EXPANSION PROJECTS



• Franklin County:

 I-57 form north of West Frankfort to south of IL 154 (Franklin) – Widen to 6 lanes & Bridge replacement - \$64M

• Jefferson County:

- I-57 from south of IL 154 to south of Bonnie Widen to 6 lanes & Bridge Replacement - \$69M
- I-57 from south of Bonnie to I-64 south Tri-Level Widen to 6 lanes & Bridge Replacement \$44.6M

FY 22-26 INTERSECTION / INTERCHANGE PROJECTS



Franklin County:

IL 149 at IL 184 – Roundabouts - \$2M

Jackson County:

- IL 13 at Spillway Rd. in Carbondale Intersection Reconstruction \$5.7M
- IL 127 at Old IL 13 in Murphysboro Intersection Reconstruction \$2M

Jefferson County:

• I-57 at IL 15 in Mt. Vernon - Interchange Reconstruction - \$45M

Perry County:

• IL 127 at IL 154 - Intersection Reconstruction & Relocate IL 127 - \$4M

Pulaski County:

IL 37 at Old US 51 – Roundabout - \$2M

Saline County:

• US 45 at Poplar St. in Harrisburg - Intersection Reconstruction - \$1.5M

Williamson County:

• IL 37 at Boyton St in Marion – Intersection Reconstruction \$4.7M

FY 22-26 REHABILITATION PROJECTS



- Alexander County:
- I-57 from Mississippi River to Mounds Rd. Resurface \$11.4M
- Franklin County:
- IL 37 from Franklin Co. line to IL 14 Reconstruction \$15M
- IL 14 from I-57 to III 37 Reconstruction \$5M
- Jefferson County:
- I-64 from Washington Co. Line to I-57 Reconstruction \$45.6M
- IL 37 from Bonnie to Franklin Co. Line Reconstruction \$10M
- Johnson County:
- I-24 from US 45 to Massac Co. line Resurface & BSMARTS \$17M
- IL 146 from Industrial Dr. to southbound I-24 Ramps in Vienna Construct 2-way left turn lane - \$5M

FY 22-26 REHABILITATION PROJECTS



- Perry County:
- US 51 from Stacy St to IL 152 in DuQuoin Reconstruction \$4M
- IL 152 from IL 127 to US 51 Reconstruction \$12M
- Pulaski County:
- I-57 from Pulaski Rd. to Perks Rd. Resurface \$10M
- Williamson County:
- IL 37 from north of Wildcat Dr. to IL 148 Reconstruction- \$15M
- Williamson & Johnson Counties:
- I-24 from I-57 to US 45 Resurface & BSMARTS \$21M
- Union County:
- IL 146 from IL 127 to Old US 51 Reconstruction \$10M
- Union & Johnson Counties:
- I-57 NB from north of IL 146 to I-24 Reconstruction \$21M



IDOT MULTI-YEAR PLAN

